

GEO-TAGGED PHOTOGRAPHS OF PHYSICAL FACILITIES AVAILABLE FOR TEACHING LEARNING IN GOVERNMENT COLLEGE OF EDUCATION, SECTOR 20-D, CHANDIGARH (Session 2022-23)



Room No. 03 (Classroom)







Room No. 09 (Classroom)


Room No. 27 (Classroom)





Room No. 28 (Classroom)

Room No. 31 (Classroom)






Room No. 32 (Classroom)



Room No. 33 (Classroom)



Room No. 34 (Classroom)

Room No. 35 (Classroom)






Seminar Room Picture 01

Seminar Room Picture 02





Library Picture 01




Library Picture 02




Language Lab Picture 01 Language Lab Picture 02






Computer Science Lab picture 1

Computer Science Lab picture 02



College Auditorium picture 01





College Auditorium picture 02

Science Lab Picture 01






Science Lab Picture 02


PGDGC and Psychology Lab Picture 01





PGDGC and Psychology Lab Picture 02 College Dispensary And Medical Services Picture 01

> Chandigarh, Chandigarh, India Government College of Education, Sector 20D, Sector 20, Chandigarh, 160020, India Lat 30.720528° Long 76.777998° 23/05/23 12:12 PM GMT +05:30



College Dispensary And Medical Services Picture 01

Google

Home Science Lab Picture 01

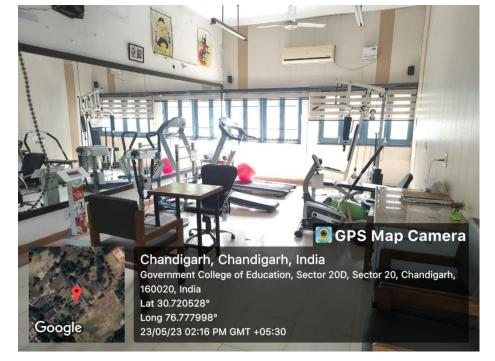


<complex-block>

 Coople

Home Science Lab Picture 01







Educational Technology Lab

Music Room



Chandigarh, Chandigarh, India Government College of Education, Sector 20D, Sector 20, Chandigarh, 160020, India Lat 30.720528° Long 76.777998° 23/05/23 02:15 PM GMT +05:30

637


7

GPS Map Camera



Fine Arts Lab Picture 1


Fine Arts Lab Picture 2



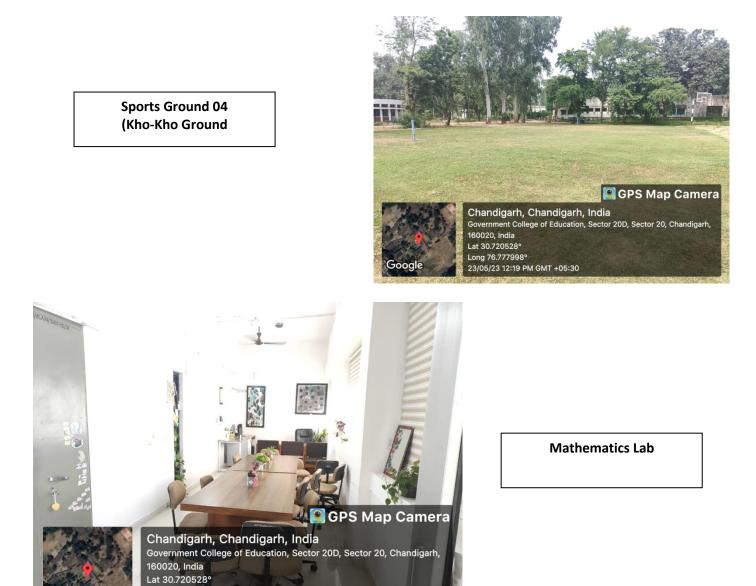


Sports Ground 02 (Volleyball) Sports Ground 01 Cricket Ground





Sports Ground 03 (Basketball)




Girls Hostel

Google

Long 76.777998°

23/05/23 12:14 PM GMT +05:30



Boys Hostel



THANK YOU

GOVERNMENT COLLEGE OF EDUCATION SECTOR 20-D, CHANDIGARH